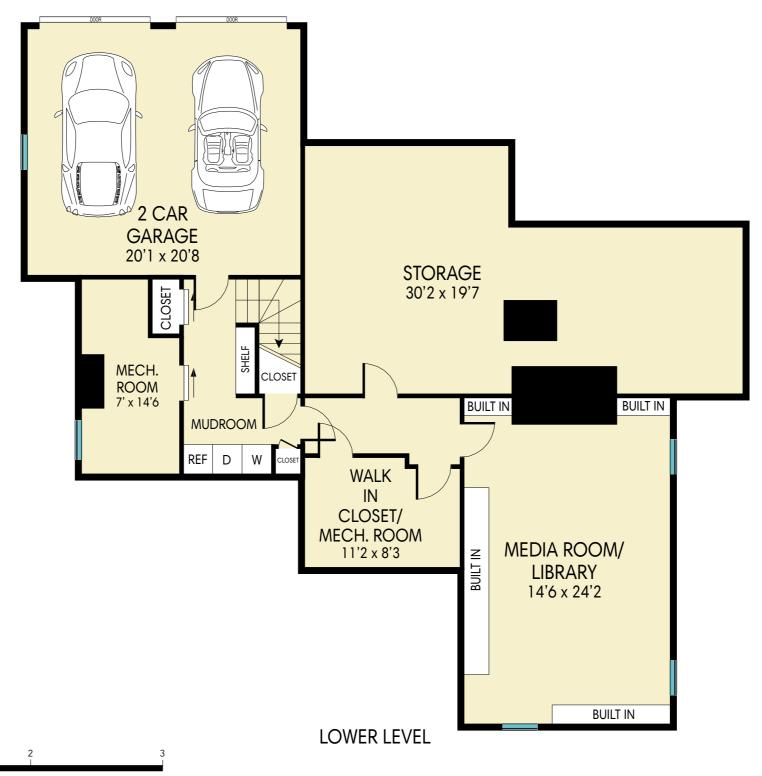


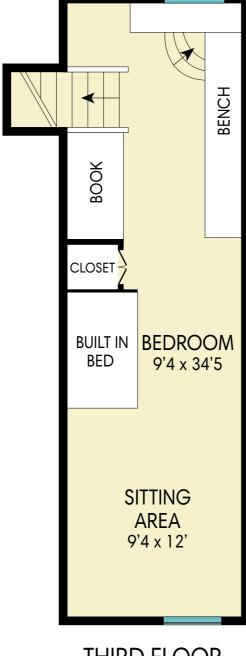
Plans shown are for presentetion purposes only and are not part of any legal document or title. They subject to errors, omissions, inaccuracies and should not be used as a sole and accurate reference. Interested parties should make their own inquiries using independent sources.

INT: 2043 FT² EXT: 1573 FT²



Plans shown are for presentetion purposes only and are not part of any legal document or title. They subject to errors, omissions, inaccuracies and should not be used as a sole and accurate reference. Interested parties should make their own inquiries using independent sources.

INT: 1715 FT²

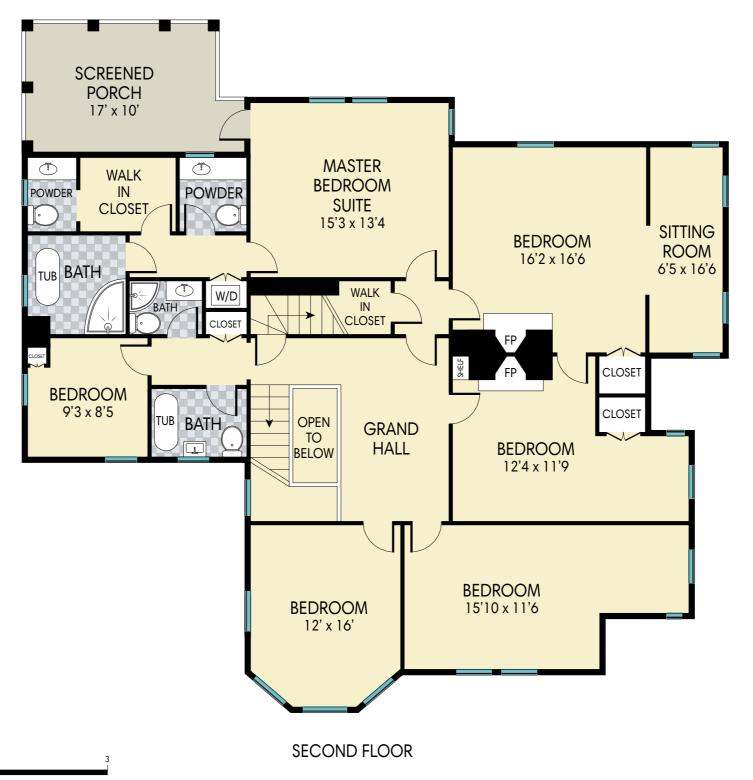






INT: 423 FT²

Plans shown are for presentetion purposes only and are not part of any legal document or title. They subject to errors, omissions, inaccuracies and should not be used as a sole and accurate reference. Interested parties should make their own inquiries using independent sources.



Plans shown are for presentetion purposes only and are not part of any legal document or title. They subject to errors, omissions, inaccuracies and should not be used as a sole and accurate reference. Interested parties should make their own inquiries using independent sources.

INT: 2237 FT²

EXT: 192 FT²